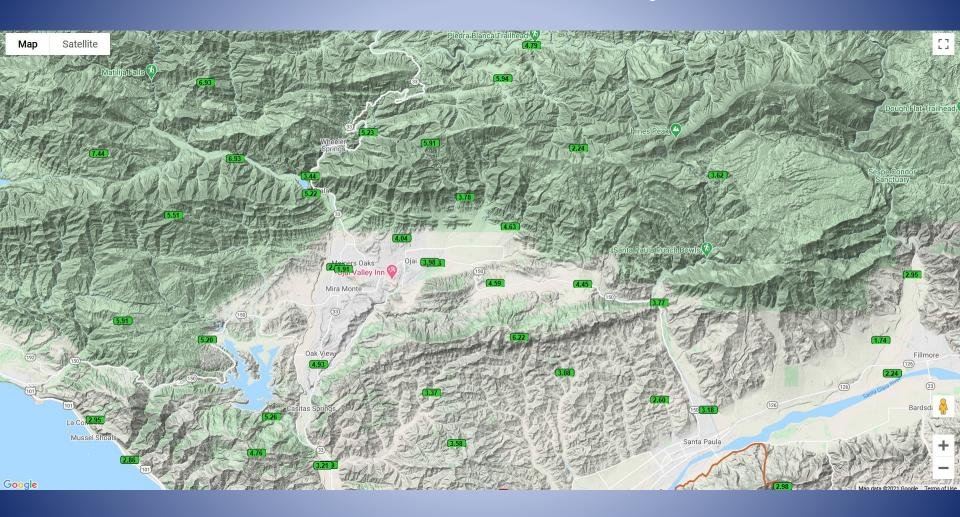
Mid-winter Sunburn Ojai Basin Conditions

OBGMA
Ojai, California

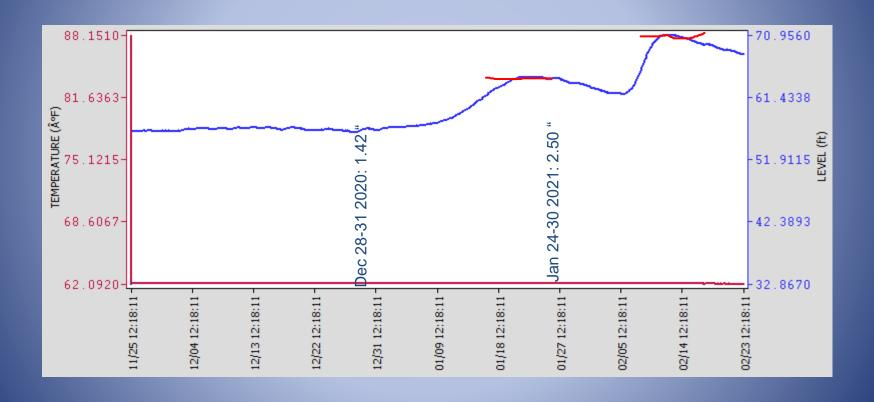
Jordan Kear, PG, CHG 25 February 2021




2020-2021 Water year



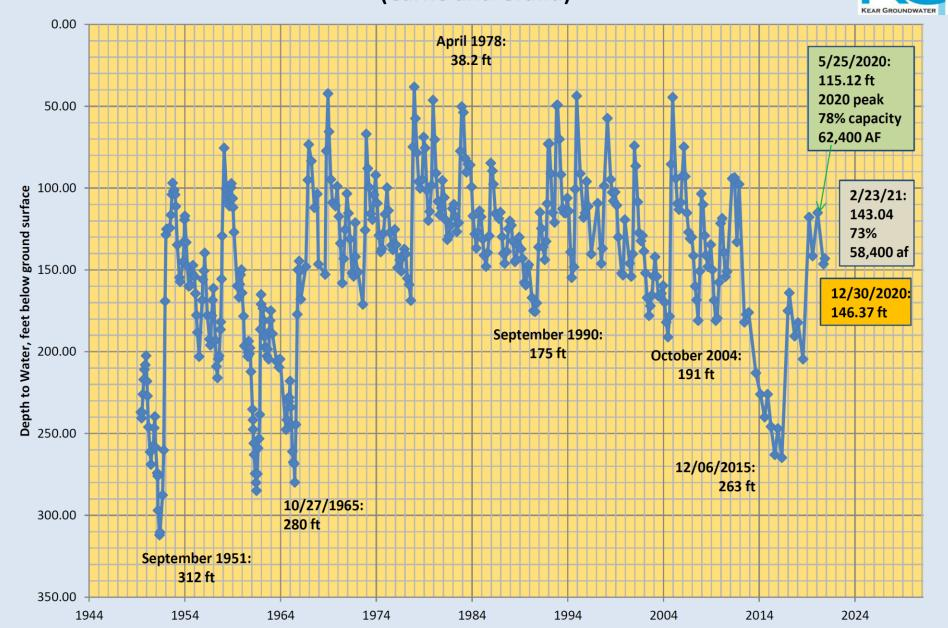
First water to reach basin SACSGRP DDMW 190-210 ft





Depth to Water: Ojai Basin Key Well Area 04N/22W-5L8 (Carne and Grand)





First Daylighting water in San Antonio
Creek







Monthly readings

- Surface outflow
- Snapshot-based
- 30 to 45 AF/mo
- WY 2020-21:
 180 AF to date

FLOW TRANSECT SURVEYS AT OJAI BASIN OUTFLOW		
Date	San Antonio Creek Flow Measurement (cfs)	Montgomerey Creek Flow Measurement (cfs)
29-Jul-2019	1.77	-
5-Sep-2019	1.14	-
26-Sep-2019	1.45	-
26-Oct-2019	1.09	-
26-Nov-2019	1.27	-
31-Dec-2019	1.63	-
29-Jan-2020	1.20	-
26-Feb-2020	0.96	-
31-Mar-2020	1.91	0.37
30-Apr-2020	2.80	0.54
28-May-2020	1.89	0.21
30-Jun-2020	1.51	0.08
18-Aug-2020	0.93	<0.01
24-Sep-2020	0.64	0.00
29-Oct-2020	0.59	0.00
30-Nov-2020	0.52	0.00
30-Dec-2020	0.60	0.05
28-Jan-2021	0.67	0.07
23-Feb-2021	0.59	0.05

